APELSCIDLA Board Agenda

May 8, 2024, 10:00 a.m. Board Room 2

agenda

oval of Minutes

APELSCIDLA Board Meeting, February 13, 2024

Comment Period*

iew

iew

ie Number 2024-00509 Carl & Duncan

i (Townsend) — Disciplinary

Number 2024-0008) Blew & Kelly) — Disciplinary

umber

- 1. Call to Order
- 2. Emergency Evacuation
- 3. Approval of Agenda
- 4. Approval of Minutes
- 5. Public Comment Period*
- 6. File Review

 - 01167 David James File Number 2024 IFF (Kelly) - Licensing
 - File Number 2024-01650 Nathaniel Oliver Rodriguez-Fuller F(Kelly)—Licensing
 - Number 2024-01651 Michael Robert Lipps IFF (Kelly) – Licensing
 - Examination Director Report
- 8. Executive Director Report
- Regulatory Update
 - **Guidance Documents**
 - i. Requirements for the Use of Topographic Surveys, Orthographic Maps or other Geospatial Data in Virginia

- ii. Onsite Sewage Systems Designed by PE's and Onsite Soil Evaluators
- iii. Comity Applicant Criteria of the Board's Current Regulations
- iv. Land Surveyor Scope of Practice
- v. Property lines along public roads without recorded fee simple right of way blic Comment for 18 VAC 10-20

 ssembly Update buse Bill 350

 Engineer in Charge with VDOT Update

 the Life of a Certified Interior Designer

 e Architects
- Public Comment for 18 VAC 10-20

10. General Assembly Update

- House Bill 350
- 11. Entrusted Engineer in Charge with VDOT Update
- 12. A Day in the Life of a Certified Interior Designer

13. Landscape Architects

- Virtual Information Sessions Available for Upcoming Proposed Chesapeake Bay Preservation Ordinance (CBPO) and Public Facilities Manual (PFM)- Emailed on February 14, 2024
- Safe Travels! Briefing Pack & Trip Info-Emailed on February 20, 2024
- FW: Surveyors Week Proclamation- Emailed on February 26, 2024
- CLARB Correspondence
 - i. New Board Executives, Members and Staff encouraged to attend ICOR Orientation – Emailed February 16, 2024
 - ii. Tomorrow! Orientation for new Board Executives, Members and Staff-Emailed on February 20, 2024
 - iii. Join us tomorrow for Part 3 of Design Meets Dialogue Emailed February 20, 2024
 - iv. Leading with Foresight: recording, slides & survey Emailed on February 24, 2024
 - v. Recording now available: Spring Licensure Summit with ASLA + CLARB - Emailed on March 17, 2024
 - Public Speaking Tips and Tricks: recording, slides & survey Emailed on March 17, 2024
 - Design Meets Dialogue: Communication resources, call for submissions Emailed on March 17, 2024
 - Tomorrow: In the Know with ARPL Emailed on March 18, 2024
 - ix. Register now for the CLARB Membership Mid-year Update Emailed on March 20, 2034

- March
 Vii. Design
 Emailer
 Viii. Tomorr
 ix. Register
 March 2

 14. Professional Engineers

 Virtual Information Virtual Information Sessions Available for Upcoming Proposed Chesapeake Bay Preservation Ordinance (CBPO) and Public Facilities Manual (PFM)- Emailed on February 14, 2024
 - Safe Travels! Briefing Pack & Trip Info- Emailed on February 20, 2024
 - FW: Surveyors Week Proclamation- Emailed on February 26, 2024
 - NCEES Correspondence
 - i. ALEC Labor Reform Policy- Emailed on February 15, 2024

- ii. Nomination of Linda H. Bergeron for Southern Zone Secretary-Emailed on February 16, 2024
- iii. Candidate for Southern Zone Secretary- Emailed on February 23, 2024
- iv. (MBA Link) To Southern Zone MBA's Emailed on February 24, 2024
- v. NCEES seeks licensed engineers' professional expertise and advice Emailed on February 26, 2024
- vi. (MBA Link) Proposed Bylaws Revisions Emailed on February 26, 2024
- vii. Fw: NCEES Southern Zone interim meeting—candidates for zone office Emailed on February 29, 2024
- viii. Universal Licensing Effects Research Emailed on March 4, 2024
- ix. EXT:NCEES Southern Zone Secretary Election Linda Bergeron Emailed on March 13, 2024
- x. Reminder: ARPL 2024 Legislative and Activities Update starts in 1 day Emailed on March 18, 2024
- xi. 2024 Southern Zone Interim Meeting materials Émailed on April 2, 2024
- xii. (MBA Link) Understanding the Mutual Recognition =0AAgreement Between NCEES and the U.K. Engineering Council – Emailed on April 2, 2024
- xiii. NCEES seeks licensed engineers' professional expertise and advice Emailed on April Emailed on April 22, 2024
- UK/NCEES Mutual Recognition Agreement Update

15. Land Surveyors

- Virtual Information Sessions Available for Upcoming Proposed Chesapeake Bay Preservation Ordinance (CBPO) and Public Facilities Manual (PFM)- Emailed on February 14, 2024
- Safe Travels! Briefing Pack & Trip Info- Emailed on February 20, 2024
- FW: Surveyors Week Proclamation- Emailed on February 26, 2024
- NCEES Correspondence
 - i. ALEC Labor Reform Policy- Emailed on February 15, 2024
 - ii. Nomination of Linda H. Bergeron for Southern Zone Secretary-Emailed on February 16, 2024
 - iii. Candidate for Southern Zone Secretary- Emailed on February 23, 2024
 - iv. (MBA Link) To Southern Zone MBA's Emailed on February 24, 2024
 - v. NCEES seeks licensed engineers' professional expertise and advice Emailed on February 26, 2024
 - vi. (MBA Link) Proposed Bylaws Revisions Emailed on February 26, 2024
 - vii. Fw: NCEES Southern Zone interim meeting—candidates for zone office Emailed on February 29, 2024
 - viii. Universal Licensing Effects Research Emailed on March 4, 2024
 - ix. EXT:NCEES Southern Zone Secretary Election Linda Bergeron Emailed on March 13, 2024

Materials cont

- x. Reminder: ARPL 2024 Legislative and Activities Update starts in 1 day Emailed on March 18, 2024
- xi. 2024 Southern Zone Interim Meeting materials Emailed on April 2, 2024
- Between NCEES and the U.K. Engineering Council Emailed on April 2, 2024 xii. (MBA Link) Understanding the Mutual Recognition =0AAgreement
- i. Submit Your Plat Today- Emailed on February 15, 2024
 ii. Register Today for the VAS Annual Convention- Emailed on February 21, 2024
 ii. VAS Important Hotel Information- Emailed on February 22, 2024
 v. Plat Deadline Only Week Away Emailed on March
 v. NCEES interactive annual report and or 2024
 Why You St. xiii. NCEES seeks licensed engineers' professional expertise and advice –
 Emailed on April - Emailed on April 22, 2024

 VAS Correspondence/Update

 Submit Your Plot Today, Emailed - Editor - Ed

VAS Correspondence/Update

- 2024
- Emailed on March 13, 2024 vii. VAS Election Results
- viii. Surveyors Week Activities Emailed on March 17, 2024
- ix. VAS 76th Annual Convention April 3-6, 2024

DCALS Correspondence

- i. DCALS Spring Banquet Dinner- Emailed on February 14, 2024
- ii. DCALS Spring Event 1 Spring Banquet 3/13/24- Emailed on February
- iii. DCALS Spring Event 2 Spring Seminar 3/22/24- Emailed on February 7, 2024 C

16. Architects

- Virtual Information Sessions Available for Upcoming Proposed Chesapeake Bay Preservation Ordinance (CBPO) and Public Facilities Manual (PFM)- Emailed on Materials cont February 14, 2024
 - Sate Travels! Briefing Pack & Trip Info- Emailed on February 20, 2024
 - FW: Surveyors Week Proclamation- Emailed on February 26, 2024
 - NCARB Correspondence
 - i. January NCARB Update- Emailed on February 14, 2024
 - ii. The Volunteer Quarterly: President Bake Shares a Mid-Year Update-Emailed on February 15, 2024
 - iii. Deveron Q. Sanders- FY23 At-large Director Candidacy- Emailed on February 15, 2024
 - iv. Candidate for FY25 At-Large Director- Emailed on February 15, 2024
 - v. NCARB January Fast Facts- Emailed on February 15, 2024
 - vi. Candidacy for Public Director- Emailed on February 20, 2024

- vii. John Patrick Redemacher- Candidacy for Second Vice President on the FY 2025 NCARB Board of Directors- Emailed on February 20, 2024
- viii. Ed Marley Candidacy for Vice President/President Elect NCARB Board of Directors Emailed on February 20, 2024
- ix. Improving the Path for Future Architects- Emailed on February 22, 2024
- x. Kevin J. Singh- Candidate for FY25 At-Large Director- Emailed on February 22, 2024
- xi. ARE Update- ARE 5.0 New Guidelines Emailed on February 24, 2024
- xii. ARE Update: NCARB Issues Sanctions for Exam Candidate Misconduct Emailed on February 27, 2024
- xiii. VA February Data Report- Emailed on February 5, 2024
- xiv. February NCARB Update- Emailed on February 14,2024
- xv. Score Report Release Timing Update Reminder Emailed on March 14, 2024
- xvi. VA March Data Report Emailed on April 2, 2024
- xvii. NCARB March Fast Facts Emailed on April 3, 2024
- xviii. ARE Update: New PSI Security Measure- Emailed on April 19, 2024
- xix. Re: Reminder: Letter of Credentials for NCARB Voting Delegate Emailed April 21, 2024
- xx. ARE Update PSI Security Update- Emailed April 23, 2024
- xxi. Congratulations to Tim Colley who won a contested election for Secretary Region 2
- AIA Correspondence
 - i. AIA Virginia March Member Newsletter Emailed on March 14, 2024
 - ii. AIA Virginia April Member Newsletter Emailed on April 17, 2024

17. Certified Interior Designers

- Virtual Information Sessions Available for Upcoming Proposed Chesapeake Bay Preservation Ordinance (CBPO) and Public Facilities Manual (PFM)- Emailed on February 14, 2024
- Safe Travels! Briefing Pack & Trip Info- Emailed on February 20, 2024
- FW: Surveyors Week Proclamation- Emailed on February 26, 2024
- CIDQ Correspondence
 - Y. New & Shiny Things! Emailed on February 16, 2024
 - ii. New Board Executives, Members and Staff encouraged to attend ICOR Orientation Emailed on February 16, 2024
 - iii. It Feels Like Just Yesterday- Emailed on February 20, 2024
 - iv. Call for Nominations is Open! Emailed on March 11, 2024
 - v. CIDQ Q2 News Emailed on April 2, 2024
- 18. Licensed and Certified Population
- 19. Financial Statements
- 20. Other Business

- 21. Conflict of Interest and Travel Vouchers
- 22. Adjourn

NEXT MEETING SCHEDULED FOR August 21st, 2024 at 10:00 AM

Agenda materials available to the public do not include disciplinary case files or application files pursuant to §54.1 108 of the Code of Virginia.

*Five minute public comment, per person, with the exception of any open disciplinary or application files.

Persons desiring to participate in the meeting and requiring special accommodations or interpretative services should contact the Department at (804) 367-8514 at least ten days prior to the meeting so that suitable arrangements can be made for an appropriate accommodation. The Department fully complies with the Americans with Disabilities Act. Persons desiring to participate in the meeting and requiring special accommodations or interpretative services should contact the Department at (804) 367-8514 at least ten days prior to the meeting so that suitable

- Call to Order

Naterials contained in this age not to be construed as regulation of the contained in the construed as regulation of the construed as regulations as regulation of the construed as regulation of the construed as regulation of the construed as regulations as regulation aterials contained in this agenda are proposed topics for discussifion of the construed as regulation of the construed as a feet with the construence of the const

BOARD FOR ARCHITECTS, PROFESSIONAL ENGINEERS, LAND SURVEYORS, CERTIFIED INTERIOR DESIGNERS AND LANDSCAPE ARCHITECTS MEETING MINUTES

The Board for Architects, Professional Engineers, Land Surveyors, Certified Interior Designers and Landscape Architects (APELSCIDLA Board) met on February 13, 2024, at Designers and Landscape Architects (APELSCIDLA Board) met on February 13, 2024, at the Department of Professional and Occupational Regulation (DPOR), 9960 Mayland Drive, Richmond, Virginia.

Members present for all or part of the meeting:

Architects
Erik Bootsma
Tim Colley
Helene Dreiling

Tim Colley
Helene Dreiling

Tim Colley
Rick Townsend

Members present for all or part of the meeting:

Land Surveyors

Vickie Anglin John Claytor

Kevin Shreiner

atherine Christian Stanley

Sent from the meeting with re

Justina Vasquez

Staff present for all or part of the meeting were:

Kishore S. T'
Brian Wolf
Steve Kirs
Ke'
Bonnie Kishore S. Thota, Director Brian Wolford, Deputy Director Steve Kirschner, LRPD Deputy Director Kate Nosbisch, Executive Director Bonnie Davis, Regulatory Operations Administrator Ecila Williams, Administrative Coordinator Bonnie Adams, Director- Complaint Analysis & Resolution Adam Cocker, Legal Analyst, Complaint Analysis & Resolution Free Williams, Director- Adjudication Elizabeth Frye, Adjudication Specialist Skylar Edwards, Post Adjudication and Licensing Specialist Greg Emerson, Executive Director- Examinations

APELSCIDLA Board Meeting Minutes February 13, 2024 Page 2 of 7

Nil Eguz, BPOR Liaison, was not present at the meeting with regrets.

Evacuation

Ms. Stokes moved to approve the agenda. Ms. Anglin seconded the motion which was unanimously approved by: Alexander, Anglin, Arnold, Bootsma, Claytor, Colley, Dreiling, Dibble, Kelly, Nair, Shreiner, Stanley, Stokes, and Townsend.

Approval of Agenda

Ms. Anglin moved to approve all the minutes in block for the following dates:

Approval of Minutes

- APELSCIDLA Statutory/Regulatory Review Committee, August 4, 2023 i.
- APELSCIDLA Certified Interior Designer Section Statutory/Regulatory ii. Review Committee, August 4, 2023
- iii. APELSCIDLA Board Meeting, November 1, 2023
- APELSCIDLA Statutory/Regulatory Review Committee, January 9, iv. 2024

Ms Alexander seconded the motion which was unanimously approved by: Anglin, Arnold, Bootsma, Claytor, Nair, Shreiner, Stanley, Stokes, and Townsend. Alexander, Anglin, Arnold, Bootsma, Claytor, Colley, Dreiling, Dibble, Kelly,

Mr. Battaglia, Executive Vice President of AIA Virginia, introduced himself to the Board.

Public Comment Period

Mr. Dixon addressed the board regarding an issue with the Virginia Department of Transportation (VDOT) and an Entrusted Engineer in Charge (EIC) interpretation.

APELSCIDLA Board Meeting Minutes February 13, 2024 Page 3 of 7

Mr. Colley recused himself from the meeting for discussion and deliberation of the file.

Recusal of Board Member

Regarding File Number 2023-01602, Raymond Lee Craighead, the Board members reviewed the Consent Order as seen and agreed by Mr. Craighead

01602 Raymond Lee Craighead

Ms. Anglin moved to accept the consent order which cites the following violation of the Board's Regulations: 18 VAC 10-20-760.D (Count 1). For thus violation, it was recommended that Mr. Craighead pay the following monetary penalties: \$250.00 for the violation contained in Count 1 and \$150.00 in Board costs, for a total monetary penalty of \$400.00. Ms. Stokes seconded the motion which was unanimously approved by: Alexander, Anglin, Arnold, Bootsma. Claytor, Dreiling, Dibble, Kelly, Nair, Shreiner, Stanley, Stokes, and Townsend.

Mr. Colley returned to the meeting.

Return of Board Member

Mr. Kelly recused himself from the meeting for discussion and deliberation of the files.

Recusal of Board Member

Regarding File Number 2024-00263, Reyad Babikir Elnafe, the Board members reviewed the record of the Informal Fact-Finding Conference, which consisted of the application file, transcripts and exhibits, and the Summary of the Informal Fact-Finding Conference.

File Number 2024-**00263 Reyad Babikir Elnafe**

Mr. Nair moved to accept the recommendation of the presiding officer and deny Mr. Elnafe's application for a professional engineer license by examination. Mr. Shreiner seconded the motion which was unanimously approved by: Alexander, Anglin, Arnold, Bootsma, Claytor, Colley, Dreiling, Dibble, Nair, Shreiner, Stanley, Stokes, and Townsend.

Regarding File Number 2023-02729, Kevin Adams, the Board members reviewed the record of the Informal Fact-Finding Conference, which consisted of 02729 Kevin the case file, transcripts and exhibits, and the Summary of the Informal Fact-Finding Conference.

File Number 2023-**Adams**

Adams was present at the meeting to address the Board and asked to take into consideration the reinstatement of his professional engineer license.

After a long discussion, Mr. Nair moved to accept the presiding officer's recommendation for no monetary penalty and for Mr. Adams to be placed on probation upon any reinstatement of his license until he provides proof satisfactory to the Board that his North Carolina professional engineer license APELSCIDLA Board Meeting Minutes February 13, 2024 Page 4 of 7

has been reinstated. Mr. Colley seconded the motion which was unanimously approved by: Alexander, Anglin, Arnold, Bootsma, Claytor, Colley, Dreiling, Dibble, Nair, Shreiner, Stanley, Stokes, and Townsend.

Regarding **File Number 2023-02696**, **Francesco Lauretti**, the Board members reviewed the record of the Informal Fact-Finding Conference, which consisted of the case file, transcripts and exhibits, and the Summary of the Informal Fact-Finding Conference.

File Number 2023 02696 Francèsco Dauretti

Ms. Nosbisch read a statement that was emailed to the Board from Mr. Lauretti supporting the presiding officer's recommendation and apologizing for not being able to be present at the meeting.

Ms. Anglin. Vice-Chair. 3: 1

Ms. Anglin, Vice-Chair, disclosed to the Board and that she is an employee of Fairfax County, as is Mr. Lauretti, however she declared that she can be fair and impartial of the deliberation of the file.

At 10:50 a.m., Mr. Shreiner moved that the meeting be recessed and that the Board immediately reconvene in closed meeting for the purpose of deliberation on disciplinary cases resulting from an Informal or Formal Hearings in order to reach a decision, as permitted by § 2.2-3710.A.27 of the Code of Virginia. Ms. Stokes seconded the motion which was unanimously approved by: Alexander, Anglin, Arnold, Bootsma, Claytor, Colley, Dreiling, Dibble, Nair, Shreiner, Stanley, Stokes, and Townsend.

Closed Meeting

At 11:23 a.m., Mr. Shreiner moved to adjourn the closed meeting and to immediately reconvene in open meeting. Ms. Stokes seconded the motion which was unanimously approved by role call vote: Alexander, Anglin, Arnold, Bootsma, Claytor, Colley, Dreiling, Dibble, Nair, Shreiner, Stanley, Stokes, and Townsend.

Open Meeting

After a brief discussion, Ms. Stokes moved to accept the violation in the Informal Fact-Finding Conference. Mr. Nair seconded the motion which was unanimously approved by: Alexander, Anglin, Arnold, Bootsma, Claytor, Colley, Dreiling, Dibble, Nair, Shreiner, Stanley, Stokes, and Townsend.

File Number 2023-02696 Francesco Lauretti continued

After a brief discussion, Mr. Bootsma moved to amend the sanction for Count 1: 18 VAC 10-20-790.9 to suspend Lauretti's license upon any reinstatement until Mr. Lauretti provides evidence satisfactory to the Board that he has been released from supervised probation. Mr. Claytor seconded the motion which was approved by: Alexander, Anglin, Arnold, Claytor, Colley, Dibble, Nair, Shreiner, Stanley, Stokes, and Townsend. Bootsma and Dreiling denied the motion. The motion to amend the sanction to suspension upon reinstatement passed with a vote of eleven to two.

APELSCIDLA Board Meeting Minutes February 13, 2024 Page 5 of 7

The Board took a recess from 11:30 a.m. to 11:54 a.m.

It was noted that the violations for this case were not voted on initially and so the case was called back before the Board to discuss the violations.

Mr. Nair moved to accept the violation in the Informal Fact-Finding Conference. Mr. Colley seconded the motion which was unanimously approved by:
Alexander, Anglin, Arnold, Bootsma, Claytor, Colley, Dreiling, Dibble, Nair,
Shreiner, Stanley, Stokes, and Townsend.

Mr. Kelly returned to the meeting.

Ms. Peay informed the Board that the appeal for Mr. Tehrani's case was dismissed, and the decision of the Board was upheld.

File Num
01137 Ha
Moghave
Tehrani

Mr. Emerson presented to the APELS Exam Statistics from January 2024 for informational purposes. Mr. Emerson stated that Tom Banks, Chief Executive Officer of CIDQ is working on hiring a systems analyst to get additional testing demographics for CIDQ.

Ms. Nosbisch stated the Executive Director Report was provided for informational purposes only

Stages Ms. Davis reviewed the in the Standard Process handout for informational purposes.

Ms. Davis informed the Board that there has been no movement at this time regarding fee adjustments.

Ms. Davis informed the Board for general regulatory review, the NOIRA is in preparation to be file as well as the fast-track items.

Ms. Nosbisch informed the Board that HB 350 has been introduced to the General Assembly, which will lower the quorum requirements for the Board. Ms Nosbisch will update the Board of the outcome once the General Assembly session is complete.

Mr. Dixon shared with the Board HB661 was stricken from the docket, however the patrons of the bill would like to see contractors not be required to employ the Entrusted Engineer in Charge as a full-time employee. VDOT, working under a policy position from the 2018 APELSCIDLA board meeting, is still requiring

Recess

Adams continued

Return of Board

File Number 2022-**01137 Hamid** Moghavemi Tehrani Update

Examination Director Report

Executive Director Report

Regulatory Update

General Assembly Update

Entrusted Engineer in Charge with **VDOT**

APELSCIDLA Board Meeting Minutes February 13, 2024 Page 6 of 7

the Entrusted Engineer in Charge to be a full-time employee of the contractor. Ms. Nosbisch stated that she will reach out to VODT for further clarification and to request proposed language which will be presented to the Board at the May 8, 2024 meeting.

Director Thota and Chief Deputy Director Wolford exited the meeting at 12:26 p.m.

Departure of DPOR Staff

The Board was presented with information from an anonymous licensed professional engineer expressing concerns regarding offshore engineering and Computer Aided Drafting (CAD) and how it is now a trend in the industry and would like the Board to address this concern. The Board took no action.

Correspondence from Public Works Engineer

Ms. Nosbisch stated the CLARB update items was provided for informational purposes.

Landscape Architect Update

Ms. Nosbisch stated the NCEES update items were provided for informational purposes.

Professional Engineer Update

Mr. Kelly and Ms. Nosbisch informed the Board about the UK/NCEES Mutual Recognition Agreement meeting in London, UK, NCEES is in agreeance with the agreement and will be presented at the Annual Meeting.

Ms. Nosbisch indicated that in addition to the NCEES update, the Virginia Association of Surveyors items were provided for informational purposes.

Land Surveyor Section Update

Ms. Nosbisch stated the NCARB and AIA information was provided for informational purposes.

Architect Section Update

Ms. Dibble exited the meeting at 1:19 p.m.

Departure of Board Member

Ms. Nosbisch stated the certified interior designer update items were provided for informational purposes.

Certified Interior
Designer Section
Update

The licensee counts as of January 1, 2024:

APELSCIDLA Businesses 5,331
Architects 7,695
Professional Engineers 30,938
Land Surveyors 1,230
Land Surveyors B 56
Land Surveyor Photogrammetrists 98

Licensed and Certified Population

APELSCIDLA Board Meeting Minutes February 13, 2024 Page 7 of 7

Certified Interior Designers 464 Landscape Architects 974

Ms. Nosbisch stated the financial statements were provided for informational purposes only.

Ms. Nosbisch informed the Board that the New Board Member Training Other Business Conference will be scheduled for October 10-11, 2024. More information will be provided in the future.

was adjourned at 1:27 h.

Kishore c Conflict of Interest forms and Travel Vouchers were completed by all members present.

Conflict of Interest Forms / Travel **Vouchers**

<u>Adjourn</u>

Kishore S. Thota, Secretary

Materials contained in this adenda as redulation of thicial board position and are not to be construed as redulation of the contained in this adenda as redulation of the contained as redulations are reduced as redulations. aterials contained in this agenda are proposed topics for discussion of official board position at the construed as fedulation of the contained in this agenda are published as fedulation of the contained in this agenda are positive of a fedulation of the contained in this agent are not to be construed as fedulation of the contained in this agent agent

- Regulatory Update
- General Assembly Update
- General Assembly Update
 Entrusted Engineer in Charge with VDOT Update
 A Day in the Life of a Certified Interior Designer

APELS STATISTICS REPORT MARCH 2021 - APRIL 2022 MARCH 2022 - APRIL 2023 MARCH 2023 - APRIL 2024

	MARCH 2021 -	APRIL 2022	
	MARCH 2022 -	APRIL 2023	70:
	MARCH 2023 -	APRIL 2024	eslo
			cussion ition
OCCUPATION	NO. TAKEN	NO. PASSED	RASS O
			PERCENT.
FE		•.(5 0
3-2021/4-2022	1120	622 💉	55.53%
3-2022/4-2022	993	5700	57.40%
3-2023/4-2024	1131	642	56.76%
		,0%,0%	
PE	0	6,:10,1	
3-2021/4-2022	173	110 110	64.16%
3-2022/4-2023	676	422	62.42%
3-2023/4-2024	778	454	58.35%
•.4	ill strock		
FS 6	6000		
3-2021/4-2022	32	16	50.00%
3-2022/4-2023	34	16	47.05%
3-2023/4-2024	43	26	60.46%
2/3			
PS			
3-2021/4-2022	07	05	71.42%
3-2022/4-2023	16	13	81.25%
3-2023/4-2024	27	15	55.55%

LS/VA STATE			
SPECIFIC			
3-2021/4-2022	81	35	43.20%
3-2022/4-2023	96	36	37.50%
3-2023/4-2024	91	37	40.65%
			491302
OCCUPATION	NO. LICENSE		40, 104
ARE			25 08,
3-2021/4-2022	429	*06	
3-2022/4-2023	462	200 810	30
3-2023/4-2024	457) os on	
		10 40,	
LARE	D. C.	6,40,0	
3-2021/4-2022	45	Mar D,	
3-2022/4-2023	60,000	9 (
3-2023/4-2024	0 69 5	A	
	.500		
CI DESIGN	CERTIFICATIONS		
TOTAL	INVIRGINIA		
3-2021/4-2022	26		
3-2022/4-2023 3-2023/4-2024	25		
3-2023/4-2024	37		
15 10			

May 3, 2024 EXAMS RSTARR



To: APELSCIDLA Board

From: Kate Nosbisch, Executive Director

For this initial update, data for the last five years of the Board's activities has been provided.

Application Statistics

The table below provides the number of applications approved to year (January 1 – December 31) since 2010 Application Statistics

The table below provides the number of applications approved for the APELSCIDLA Board per calendar year (January 1 – December 31) since 3010

Applications Approved					
Year	2024*	2023	2022 2021	2020	2019
App Numbers	1,220	3,631	3,353 3,540	2,735	3,628

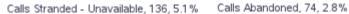
^{*}As of 04/24/2024

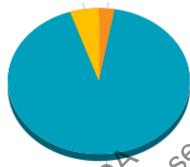
Applications Approved by Profession 2024*					
Profession	Arch	PE O DES	CID	LA	Businesses
App Numbers	173	653 29	16	16	150

^{*}As of 04/24/2024

The APELSCIDLA Board's call center has received a total of 7,584 phone calls between January 1, 2023







The APELSCIDLA Bo	ard's call center has received a tota	al of 928 phone call	s between Janu	ary 1, 2024, to
	31, 2024. The chart below illustrat	tes the calls receive	d in more deta	il:
				SSI
	Calls Stranded - Unavailable, 136, 5.1% C	alls Abandoned, 74, 2.8%		(0), (0)
Fmail Statistics	C.E. C.	alls Answered, 2437, 121	pics for di	ess per
Email Statistics	1 31	119r, 101		
The table below out	tlines the number of emails receive	d through the Boar	d's email addre	ess per
calendar year (Jan 1	I-Dec 31)	COV		·
	20, 25,	Υ-		
Vacu	Email Co		2020	2040
Year # of Emails	2024* 2023 2022 7,441 24,429 16,318	2021 3 15,317	2020 13,528	2019 9,339
*As of 04/01/2024	7,741	13,317	13,320	3,333
	60 CO,			
Board Case State	stics Ø			
S: 2012 =17-0	V 11 11 1 1400 20 20 2			
Since 2018, The Boa	ard has adjudicated 103 cases: 39 D	isciplinary and 64 L	icensing.	
Disciplinary	-			
9,01				
	ders – 13; Consent Orders – 26			
	ocations – 9 ensions – 1			
Susp	E11210112 — T			

Stakeholder Engagement & Outreach

02/05/24-02/08/24 Part of NCEES US Delegation to London along with Jim Kelly, Chair, to discuss Mutual Recognition Agreement for Professional Engineers between the US and UK
02/09/24- NCARB Realignment Committee Virtual Meeting
02/04/24- CLARB Webinar Leading with Foresight
02/16/24- NCEES Call
02/20/24- NCARB MBE Committee Virtual Meeting
02/21/24- NCARB Region 2 Virtual Meeting
02/23/24- NCARB Realignment Workgroup Virtual Meeting
02/23/24- NCARB MBE Virtual Meeting

02/29/24-03/02/24- NCARB Regional Summit along with Tim Colley, Architect and Erik Bootsma, Architect

04/02/24- Meeting with Paul Battaglia, AIA, Executive Vice President, Virginia

04/04/24-04/06/24- NCEES Southern Zone Meeting in Asheville, NC along with Jim Kelly, PE, Vickie Anglin, LS, John Claytor, LS, and Rick Townsend, PE

04/10/24- NCARB MBE Virtual Meeting

04/11/24- NCARB Professional Conduct Webinar

24- NCARB National Leadership Institute Committee

04/19/24 NCARB Region 2 Pre-board Call

04/23/24- Lunch with British Trade Envoy, which included Sir Conor Burns: UK Prime Minister's Trade Envoy, Glyn Rice-Mundy: North America Bilateral Trade Relations, Gregor Catto: Senior Trade Policy Advisor, British Embassy Washington, Grace Lowden: Programme Manager, Department of Business and Trade, Lizbeth Casco White: Deputy Secretary of Labor, Kishore Thota: Director, Brian Wolford:

Nosbisch, Executive

Nosbisch, Executive

Rectangly of the state of th

VIRGINIA ACTS OF ASSEMBLY — CHAPTER

An Act to amend and reenact §§ 54.1-403 and 54.1-405 of the Code of Virginia, relating to Department of Professional and Occupational Regulation; Board for Architects, Professional Engineers, Land Surveyors, Certified Interior Designers and Landscape Architects; quorum and signoture requirements.

6 7

1

3

4 5

8

9 10

11 12

13 14

15

16

17 18

19 20

21

22

Be it enacted by the General Assembly of Virginia:

1. That § 54.1-403 and 54.1-405 of the Code of Virginia are amended and reenacted as follows: § 54.1-403. Board members and officers; quorum.

§ 54.1-403. Board members and officers; quorum.

The Board for Architects, Professional Engineers, Land Surveyors, Certified Interior Designers and Landscape Architects shall be composed of 15 members as follows: three architects, three professional engineers, three land surveyors, two landscape architects, two certified interior designers, and two nonlegislative citizen members.

Approved

Except for the nonlegislative citizen members appointed in accordance with § 54.1-107, Board members shall have actively practiced or taught their professions for at least 10 years prior to their appointments. The terms of Board members shall be four years.

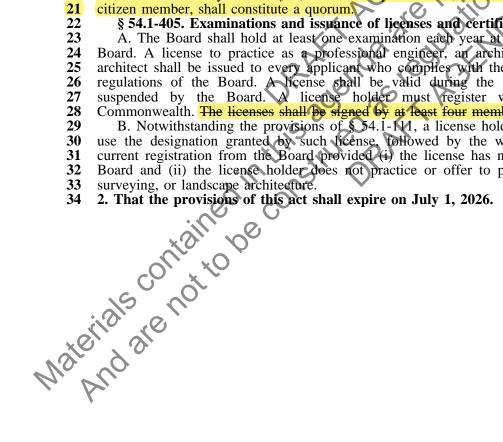
The Board shall elect a president and vice-president from its membership.

Nine Board members, consisting of two engineers at least one engineer, two architects one architect, two one land surveyors surveyor, one landscape architect, one interior designer, and one nonlegislative citizen member, shall constitute a quorum.

zen member, shall constitute a quorum.
§ 54.1-405. Examinations and issuance of licenses and certificates.

A. The Board shall hold at least one examination each year at times and locations designated by the Board. A license to practice as a professional engineer, an architect, a land surveyor, or a landscape architect shall be issued to every applicant who complies with the requirements of this chapter and the regulations of the Board. A license shall be valid during the life of the holder unless revoked or suspended by the Board. A license holder must register with the Board to practice in the Commonwealth. The licenses shall be signed by at least four members of the Board.

B. Notwithstanding the provisions of \$54.1-141, a license holder who has retired from practice may use the designation granted by such license, followed by the word "emeritus," without possessing a current registration from the Board provided (i) the license has not been revoked or suspended by the Board and (ii) the license holder does not practice or offer to practice architecture, engineering, land





Guidance Document

To:

From:

Date:

Re:

Purpose

Regulants & Other Members of the Public

Virginia Board for Architects, Professional Engineers, Land Surveyors, Certified Interior Designers, and Landscape Architects (APELSCIDLA Board)

June 30, 2011 (Revised September 15, 2015)

Requirements for the Use of Topographic Surveys, Orthographic Maps or other Geospatial Data in Virginia

DSE

Dose of this document is to clarify The purpose of this document is to clarify 18VAC10-20-382.B.11 performance standards for conducting topographic surveys, and the use of these maps and other geospatial data.

Statement Requirement for

Currently, Board regulations require that a certification statement be included with all topographic surveys:

A statement, in the following form, shall be shown of	on or contained in plats, maps, or digital
geospatial data including metadata:	
	project) was completed under the direct and
responsible charge of,	(Name of Surveyor or Surveyor
Photogrammetrist) from an actual 🗆 Ground or 🗆 Ai	irborne (check the one that is applicable)
survey made under my supervision; that the imager	y and/or original data was obtained on
(Date); and that this plat, map, or	digital geospatial data including metadata
meets minimum accuracy standards unless otherwi	se noted."

The statement indicates that the "Name of Surveyor or Surveyor Photogrammetrist" is required. The individuals authorized to perform topographic surveys are land surveyors and surveyor photogrammetrists licensed pursuant to 54.1-400 (et seg.) of the Code of Virginia. However, licensed architects and professional engineers are also authorized by Virginia statute to perform topographic surveys provided the survey is incidental to the architectural or engineering project, respectively:

§ 54.1-401. Exemptions.

"The following shall be exempted from the provisions [surveyor license] of this chapter:

- 1. Practice of professional engineering and land surveying by a licensed architect when such practice is incidental to what may be properly considered an architectural undertaking.
- 2. Practice of architecture and land surveying by a licensed professional engineer when such practice is incidental to an engineering project."

It is the intent of the Board's regulations that the statement required by 18VAC10-20-382.B.11 of the Board's regulations be signed by whichever professional completed the survey- surveyor, surveyor photogrammetrist, architect, or professional engineer.

Survey Performance Standard

Board regulations also require that any licensed professional, authorized to perform a survey, must perform the survey to the standards contained in 18VAC10-20-382 of the Board's regulations:

18VAC10-20-730.C

"The professional shall adhere to the minimum standards and requirements pertaining to the practice of his own profession, as well as other professions if incidental work is performed."

When a licensed surveyor or surveyor photogrammetrist performs a topographic survey. Or if any

When a licensed surveyor or surveyor photogrammetrist performs a topographic survey or if an architect or professional engineer performs a topographic survey incidental to an architectural or engineering project, respectively, he must seal, sign, and date the survey per Board regulations:

18VAC10-20-382.A

"The minimum standards and procedures set forth in this section are to be used for topographic surveys performed in the Commonwealth of Virginia pursuant to Chapter 4 (§ 54.1-400 et seq.) of Title 54.1 of the Code of Virginia. The application of the professional's seal, signature and date as required by these regulations shall be evidence that the topographic survey is correct to the best of the professional's knowledge and belief, and complies with the minimum standards and procedures."

and date even in situations where a license is not Board regulations also require a seal, signature

18VAC10-20-760.B.4

"The seal of each professional responsible for each profession shall be used and shall be on each document that was prepared under the professional's direction and for which that professional is responsible. If one of the exemptions found in § 54.1-402 of the Code of Virginia is applicable, a professional licensed or certified by this board shall nevertheless apply his seal to the exempt work."

Use of Unregulated Topographic Surveys

The Code of Virginia requires that a topographic survey be performed by a professional who is duly licensed by the Board. Topographic surveys used in the design, modification, construction of improvements to real property, or for flood plain determination must be sealed, signed, and dated by the licensed professional who performed the survey or directly supervised the person who performed the survey. A topographic survey that is not sealed, signed, and dated by a professional must only be used for general information pursuant to Virginia statute:

§ 54.1-402.C Further exemptions from license requirements for architects, professional engineers, and land surveyors.

(third paragraph) "Any person not licensed pursuant to subsection B of § 54.1-404 or 54.1-406 preparing documentation pursuant to subsection C of § 54.1-402 shall note the following on such documentation: "Any determination of topography or contours, or any depiction of physical improvements, property lines or boundaries is for general information only and shall not be used for the design, modification, or construction of improvements to real property or for flood plain determination."

Use of Unregulated Geospatial Data

In 2012, a state-wide orthographic database for general use by the public was created. Since that time, it has come to the attention of the APELSCIDLA Board that these maps may have been used, or may currently be being used, for professional design services, including, but not necessarily limited to, design of improvements to real property, flood plain determination for the determination of flood zone limits, downstream flood inundation zones below regulated dams and the design of public roads. That noted, pursuant to §54.1-402.C, all regulants are advised that these maps do not approach the level of accuracy for use in providing design services; therefore, design professionals are cautioned that the use of this public data may be deemed a violation, as this data professionals are cautioned that the use of this public data may be deemed a violation, as this data does not meet the minimum standards of accuracy required for use by design professionals and may be injurious to the health, safety and welfare of the public.

Summary

The excerpts from Virginia statutes and Board regulations are provided above for your socious the best from the administration.

help you locate the text from the administrative and positive law that establishes the Board's authority. To conclude the information above, the following summaries of this document are provided:

- Although the Board's regulations indicate that the survey statement requires the "Name of Surveyor or Surveyor Photogrammetrist", the architector engineer who performed the survey, or directly supervised the individual who performed the survey, must place his name on the statement required by the regulations.
- 2. Surveys must be performed to the standards established in the Board's regulations whether the survey is performed by a licensed surveyor, surveyor photogrammetrist, architect, or professional engineer as indicated in this document. All surveys, regardless of whether exempt from statutory licensure requirements, must be sealed, signed, and dated by the professional who performed the survey or directly supervised the individual who performed the survey.
- 3. Any professional licensed by the Board, who utilizes a topographic survey to perform professional work must ensure that the survey is sealed, signed, and dated properly as
- Juleets and GIS data, unregulated orthographic surveys, or other unre graphic surveys prepared pursuant to §54.1-402.C of the Code of Virginia, may to for general information and need not be signed and sealed. The use of unsigned information must include a statement clearly depicting the use of those documents and their origin. 4. USGS quad sheets and GIS data, unregulated orthographic surveys, or other unregulated topographic surveys prepared pursuant to §54.1-402.C of the Code of Virginia, may be used for general information and need not be signed and sealed. The use of unsigned information



Guidance Document

The purpose of this document is to clarify the requirements for onsite sewage systems designs as completed by a licensed professional engineer (PE) or a licensed onsite soil evaluator. All systems consist of both the treatment and dispersal components.

3ackground

54.1-406 of the Code of Virginia requires a license engineering unless otherwise exemption engineering unless otherwise exemptions.

A. Unless exempted by §§ 54.1-401, 54.1-402, or 54.1-402.1, a person shall hold a valid license prior to engaging in the practice of architecture or engineering which includes design, consultation, evaluation or analysis and involves proposed or existing improvements to real property.

§ 54.1-402 of the Code of Virginia contains various exemptions from licensure for specific activities meeting specific conditions. The full text of the licensure exemption regarding onsite sewage systems is contained in § 54.1-402(A)(11) reads as follows:

§ 54.1-402 Further exemptions from license requirements for architects, professional engineers, and land surveyors.

- A. No license as an architect or professional engineer shall be required pursuant to § 54.1-406 for persons who prepare plans, specifications, documents and designs for the following, provided any such plans, specifications, documents or designs bear the name and address of the author and his occupation:
- Materials col 1. Conventional and alternative onsite sewage systems receiving residential wastewater, under the authority of Chapter 6 of Title 32.1, designed by a licensed onsite soil evaluator, which utilize packaged equipment, such as equipment of catalogued standard design that has been coordinated and tested by the manufacturer, and complies with all applicable codes, provided (i) the flow is less than 1,000 gallons per day; and (ii) if a pump is included, (a) it shall not include multiple downhill runs and must terminate at a positive elevational change; (b) the discharge end is open and not pressurized; (c) the static head does not exceed 50 feet; and (d) the force main length does not exceed 500 feet.

SECTION A: Onsite Sewage Systems Receiving Residential Wastewater

Normally, a PE license is required to design an onsite sewage system; however, pursuant to the exemption listed above, an onsite soil evaluator, who holds the appropriate license issued by the Board for Waterworks and Wastewater Works Operators and Onsite Sewage System Professionals ("WWWOOSSP Board",) may design an onsite sewage system receiving residential wastewater so long as the system meets all of the following criteria:

- 1. Utilizes packaged equipment, such as equipment of catalogued standard design that has been coordinated and tested by the manufacturer, and complies with all applicable codes;
- 2. Produces a flow which is less than 1,000 gallons per day; and
- 3. The pump (if a pump is included) does not include multiple downhill runs, terminates at a positive elevational change; the discharge end is open and not pressurized; the static head does not exceed 50 feet; and the force main length does not exceed 500 feet.

As long as all three of the above criteria are met, a PE license is not required and the onsite sewage system receiving residential wastewater may be designed by an onsite soil evaluator, who holds the appropriate license issued by the WWWOOSSP Board. However, if any of the above three conditions are not met, the onsite sewage systems receiving residential wastewater (and not just that component) must be designed by a licensed PE.

If the onsite sewage system that does not meet *each* of the three criteria *in Section A* the onsite system must be designed by a licensed PE. For any condition that is not met, it is not acceptable to have a PE sign and seal only that component; the PE is responsible for the entire system design. An onsite soil evaluator shall be responsible for any work he performs regarding a soil evaluation. A PE shall be responsible for the work he performs based on the soil evaluation. The PE must sign and seal the entire system because the licensed onsite soil evaluator no longer meets the exemption contained in § 54.1-402(A.)(11).

An onsite sewage system receiving residential wastewater that meets the above three criteria may be designed by a licensed onsite soil evaluator, who holds the appropriate license issued by the WWWOOSSP Board, in accordance with § 54.1-402(A)(11). Should a PE be involved in any design of the system, regardless if a PE license is required, the PE must sign and seal his work pursuant to Board regulations.

SECTION B. Residential Wastewater

§ 54.1-400 of the Code of Virginia states, in part:

"Residential wastewater" means sewage (i) generated by residential or accessory uses, not containing storm water or industrial influent, and having no other toxic, or hazardous constituents not routinely found in residential wastewater flows, or (ii) as certified by a professional engineer.

The fact that the locality has approved a use as an "accessory use" for zoning or other purposes is not dispositive to the determination that the wastewater constitutes "residential wastewater" as defined by § 54.1-400.

Factors to consider in determining whether the wastewater meets the definition of subsection (i) of "Residential wastewater" contained in § 54.1-400 include, but are not limited to:

- 1. Does the location/source of the wastewater come from a structure that is primarily a residence?
- 2. Is the accessory use incidental and subordinate to the primary residence?
- Justice that e.

 John toxics or

 Jas chemicals, incree.

 The above three questions is "No

 John to determine wastewater characterizations

 Length shall only be done by a licensed PE.

 John to determine wastewater characterizations

 Length shall only be done by a licensed PE.

 John the waster is of residential strength, then an onsite soil evaluator, we suited by the WWWOOSSP Board may design the system. A PE with the wastewater is of residential strength, shall sign and seal his work. 3. Does the wastewater from the structure that enters the onsite sewage system not contain storm water, industrial influents, other toxics or hazardous constituents not routinely found in residential wastewater such as chemicals, increased Biochemical Oxygen Demand or Total

If the answer to any of the above three questions is "No" then a licensed PE must certify that the

Further, calculations to determine wastewater characterizations or to certify that the wastewater is of

If the onsite system meets the criteria of Section A, and B or a PE has determined and certified the wastewater is of residential strength, then an onsite soil evaluator, who holds the appropriate license issued by the WWWOOSSP Board may design the system. A PE who has determined and certified



To: Regulants & Other Members of the Public

From: Virginia Board for Architects, Professional Engineers, Land Surveyors, Certified Interior Designers, and Landscape Architects (APELSCIDLA Board)

Date: June 12, 2012

Re: Comity Applicant Criteria of the Board's Current Regulations (eff. July 1, 2010)

Purpose

The purpose of this document is to clarify the application regularements from the Board for licensure or certification via copritive based utside of Virginia.

Architects

Applicants for architect licensure via comity must be currently licensed as an architect (and in good standing) in another jurisdiction of the United States or a province of Canada. Applicants without a NCARB certificate must meet (as of today) the Virginia licensing requirements that they would have needed to meet when they were first licensed as an architect by another jurisdiction of the United States or a province of Canada.

For example: John Smith was first licensed as an architect in Ohio on 11/17/1985. He is presently licensed in Texas and is in good standing. He is applying for a Virginia architect license via comity. The Board regulations in effect on 11/17/1985 (the date Mr. Smith was first licensed) were last updated 10/18/1985. Therefore, Mr. Smith must demonstrate that, as of today, he meets the requirements of the Board's regulations effective 10/18/1985.

Applicants for architect licensure via comity who hold a valid NCARB certificate, are currently licensed as an architect, and in good standing are not required to demonstrate they meet any other education, examination, or experience requirements of the Board's current regulations effective 7/1/2010.

Applicants who do not meet either of the above two circumstances must satisfy the initial licensing requirements of the Board's current regulations effective 7/1/2010. These requirements are the same requirements which first-time license applicants must meet.

Professional Engineers (PE)

Applicants for PE licensure via comity must be currently licensed as a PE (and in good standing) in another jurisdiction of the United States. Applicants must successfully demonstrate that their first PE license was issued based on having met education, experience, and examination requirements which were substantially equivalent to Virginia's requirements at the same time of the applicant's original licensure. Additionally, comity applicants must submit three current references.

For example: Adam Jones was first licensed as a PE in Florida on 5/22/1994. He is presently licensed in California and is in good standing. He is applying for a Virginia PE license via comity. The Board regulations in effect on 5/22/1994 (the date Mr. Jones was first licensed) were last updated 5/19/1994. Therefore, Mr. Jones must demonstrate that when he was first licensed in Florida, he would have met the licensing requirements of the Board's regulations effective 5/19/1994. He must also submit three references.

If Mr. Jones cannot demonstrate that he met the Board's PE licensure requirements when he was first licensed in Florida on 5/22/1994, he must satisfy the initial licensing requirements of the Board's current regulations effective 7/1/2010. These requirements are the same requirements which first-time license applicants must meet.

Land Surveyors

Applicants for land surveyor licensure via comity must be currently licensed as a land surveyor (and in good standing) in another jurisdiction of the United States. Applicants must successfully demonstrate that their first land surveyor license was issued based on having met education, experience, and examination requirements which were substantially equivalent to Virginia's requirements at the same time of the applicant's original licensure. Applicants must also pass the Virginia state-specific examination.

For example: Susan Johnson was first licensed as a land surveyor in North Carolina on 4/5/2001. She is presently licensed in Maryland and is in good standing. She is applying for a Virginia land surveyor license via comity. The Board regulations in effect on 4/5/2001 (the date Ms. Johnson was first licensed) were last updated 12/1/1999. Therefore, Ms. Johnson must demonstrate that when she was first licensed in NC, she would have met the requirements of the Board's regulations effective 12/1/1999. She is also required to pass the Virginia state-specific examination regardless of any other examinations she has completed.

If Ms. Johnson cannot demonstrate that she met the Board's land surveyor licensure requirements when she was first licensed in NC, she must satisfy the initial licensing requirements of the Board's current regulations effective 7/1/2010. These requirements are the same requirements which first-time license applicants must meet.

Landscape Architects

Applicants for landscape architect licensure via comity must be currently licensed as a landscape architect (and in good standing) in another jurisdiction of the United States. Applicants must successfully demonstrate that their first landscape architect license was issued based on having met education, experience, and examination requirements which were not in conflict with, and at least as rigorous as, Virginia's statutory and regulatory requirements at the same time of the applicant's original licensure.

For example: Brad Moore was first licensed as a landscape architect in New Jersey on 8/14/2004. He is presently licensed in Massachusetts and is in good standing. He is applying for a Virginia landscape architect license via comity. The Board regulations in effect on 8/14/2004 (the date Mr. Moore was first licensed) were last updated 3/1/2002. Therefore, Mr. Moore must demonstrate that when he was first licensed in NJ, he would have met the requirements of the Board's regulations effective 3/1/2002.

Applicants for landscape architect licensure via comity who hold a valid CLARB certificate, are currently licensed as a landscape architect, and in good standing are not required to demonstrate they meet any other education, examination, or experience requirements of the Board's regulations.

If Mr. Moore cannot demonstrate that he met the Board's landscape architect licensure requirements on 8/14/2004, he must satisfy the initial licensing requirements of the Board's current regulations effective 7/1/2010. These requirements are the same requirements which first-time license applicants must meet.

Interior Designers

Applicants for interior designer certification via comity must be currently licensed or certified as an interior designer (and in good standing) in another jurisdiction of the United States. Applicants must successfully demonstrate that their first interior designer license or certification was issued based on having met education, experience, and examination requirements which were equal to the Board's requirements at the same time of the applicant's original licensure or certification.

For example: Jane Smith was first licensed as an interior designer in New York on 12/4/2005. She is presently certified in Georgia and is in good standing. She is applying for Virginia interior designer certification via comity. The Board regulations in effect on 12/4/2005 (the date Ms. Smith was first licensed or certified) were last updated 12/1/2004. Therefore, Ms. Smith must demonstrate that when she was first licensed in New York, she would have met the requirements of the Board's regulations effective 12/1/2004.

If Ms. Smith cannot demonstrate that she met Virginia's interior designer certification requirements on 12/4/2005, she must satisfy the initial certification requirements of the Board's current regulations effective 7/1/2010. These requirements are the same requirements which first-time certification applicants must meet.

Summary

Applicants for architect licensure via comity must either have a NCARB certificate or demonstrate that they meet (as of today) the Board requirements which were in effect when their first architect license was issued.

Applicants for PE, land surveyor, and landscape architect (without a CLARB certificate) licensure via comity must demonstrate that they would have met the Board's requirements had they applied in Virginia at the same point in time during which they were first licensed by a state other than Virginia. This means that all supporting documentation must clearly show that the experience, examination, and education requirements were satisfied at the time their first license was issued.

Applicants for interior designer certification by comity must demonstrate that they would have met the Board's requirements had they applied in Virginia at the same point in time during which they were first certified or licensed by a state other than Virginia. This means that all supporting documentation must clearly show that the experience, examination, and education requirements were satisfied at the time their first license or certification was issued.



COMMONWEALTH of VIRGINIA

Department of Professional and Occupational Regulation

Terence R. McAuliffe Governor

> Virginia Localities To:

From: Kate Nosbisch, Executive Director, Virginia APELSCIDLA Board

Date: September 23, 2016

Re: Land Surveyor Scope of Practice

Secretary of Commerce and Trade Jan W. DeBoer Director It has been brought to the attention of the Virginia Board for Architects, Professional Engineers, Land Surveyors, Certified Interior Designers and Landscape Architects (APELSCIDLA) that there may be a misconception in some Virginia localities as to the regulatory permitted scope of professional practice a licensed land surveyor and land surveyor B may provide, including, but not necessarily limited to, the design of Stormwater Management Projects. The Board has also been advised that some localities have adopted rules, standards or regulations that are more restrictive, such as placing limits on the disturbed area of a site that a land surveyor and land surveyor B may design and/or not accepting a design which is provided by a land surveyor that is otherwise allowed by the state statutes. Therefore, this clarification of Virginia Code is provided for guidance.

Per §54.1-400 of the Code of Virginia by definition, a "land surveyor" means a person who, by reason of his knowledge of the several sciences and of the principles of land surveying, and of the planning and design of land developments acquired by practical experience and formal education, is qualified to engage in the practice of land surveying, and whose competence has been attested by the Board through licensure as a land surveyor.

In that same section of the Code, the "practice of land surveying" is defined as follows: includes surveying of areas for a determination or correction, a description, the establishment or reestablishment of internal and external land boundaries, or the determination of topography, contours or location of physical improvements, and also includes the planning of land and subdivisions thereof. The term "planning of land and subdivisions thereof" shall include, but not be limited to, the preparation of incidental plans and profiles for roads, streets and sidewalks, grading, drainage on the surface, culverts and erosion control measures, with reference to existing state or local standards.

As to the permitted practice of a land surveyor, the Board has determined that the practice of land surveying is not limited by the amount of disturbed area associated with any survey or plan. Further, the Board has also determined that under the provision of "planning of land and subdivisions thereof" above, a regulant is permitted to design and prepare plans for stormwater

Virginia Localities September 23, 2016 Page 2 of 2

management and water quality facilities provided that such design is for systems that convey "drainage on the surface" for which the design, application and calculations are based on current state or local standards, as well as "as built" surveys of Stormwater Management facilities. The Board considers the *Virginia Stormwater Management Handbook* and the application of the *Virginia Runoff Reduction Method* as current state standards.

§ 54.1-408. Practice of land surveying; subdivisions define a land surveyor B's scope of practice:

In addition to the work defined in § 54.1-400, a land surveyor may, for subdivisions, site plans and plans of development only, prepare plats, plans and profiles for roads, storm drainage systems, sanitary sewer extensions, and water line extensions, and may perform other engineering incidental to such work, but excluding the design of pressure hydraulic, structural, mechanical, and electrical systems. The work included in this section shall involve the use and application of standards prescribed by local or state authorities. The land surveyor shall pass an examination given by the Board in addition to that required for the licensing of land surveyors as defined in § 54.1-400. Any land surveyor previously licensed pursuant to subdivision (3) (b) of former § 54-17.1 may continue to do the work herein described without further examination. Except as provided, nothing contained herein or in the definition of "practice of land surveying" in § 54.1-400 shall be construed to include engineering design and the preparation of plans and specifications for construction.

As to the permitted practice of a land surveyor B, the Board has determined the land surveyor B can perform all the activities of a land surveyor and in addition, the design for storm drainage systems, sanitary sewer extensions, and water line extensions and other engineering incidental to such work.

In closing, localities are reminded that, while they are within their rights to adopt more restrictive rules, standards or specifications with regard to development standards, they should not adopt more restrictive rules, standards or specifications that limit the scope of practice of licensed professionals governed by the Virginia Board for Architects, Professional Engineers, Land Surveyors, Certified Interior Designers and Landscape Architects at the Department of Professional and Occupational Regulation.

If you have any questions, please feel free to contact the Virginia APELSCIDLA Board at (804) 367-8514.

Thank you.

cc: Virginia Department of Transportation
Virginia Department of Environmental Quality
Virginia Department of Health

In accordance with § 2.2-4002.1 of the Code of Virginia, this proposed guidance document conforms to the definition of a guidance document in § 2.2-4101.



Virginia Board for Architects, Professional Engineers, Land Surveyors, Certified Interior Designers, and Landscape Architects (APELSCIDLA Board)

GUIDANCE DOCUMENT:

Property lines along public roads without recorded fee simple right of way

Adopted July 15, 2020 Effective December 1, 2020

Applicable Regulations

18VAC10-20-370.B. Minimum standards and procedures for land boundary surveying practice. Research Procedure. The professional shall search the land records for the proper description of the land to be surveyed and obtain the description of adjoining land(s) as it pertains to the common boundaries. The professional shall have the additional responsibility to utilize such other available data pertinent to the survey being performed from any other known sources. Evidence found, from all known sources, including evidence found in the field, shall be carefully compared in order to aid in the establishment of the correct boundaries of the land being surveyed. The professional shall clearly identify on the plats, maps, and reports inconsistencies found in the research of common boundaries between the land being surveyed and the adjoining land(s). It is not the intent of this regulation to require the professional to research the question of title or encumbrances on the land involved.

18VAC10-20-370.C. 4. Minimum standards and procedures for land boundary surveying practice. Minimum Field Procedures. Monumentation. As a requisite for completion of the work product, each land boundary survey of a tract or parcel of land shall be monumented with objects made of permanent material at all corners and changes of direction on the land boundary with the exceptions of meanders, such as meanders of streams, tidelands, lakes, swamps and prescriptive rights-of-way, and each such monument, other than a natural monument, shall, when physically feasible, be identified by a temporary witness marker. Where it is not physically feasible to set actual corners, appropriate reference monuments shall be set, preferably on line, and the location of each shall be shown on the plat or map of the land boundary.

Issue

Solving any boundary retracement problem requires two elements: the written intention of the parties and the physical evidence that documents or witnesses the written intention. What is the surveyor to do when the road is a prescriptive right?

This guidance document highlights the generally acceptable practices for surveys along prescriptive roads. There are many of these roads in Virginia. Prescriptive easements arise from continuous use of a particular area for a particular purpose for a requisite period with knowledge and acquiescence of the owners. These easements are thought vested in the public interest for purpose and right-of-passage over the way.

Background

Surveying after someone placed monuments 15' from the centerline of the traveled way along a prescriptive easement road can raise questions. Did they intend to sever the 15' strip? Did they record a plat of survey, and metes and bounds description where they reference those as an offset to the centerline?

Consider the Virginia Administrative Code provides that prescriptive easement roads need *not* be monumented (18VAC10-20-370.C.4).

Do we treat found, called pipe along the sidelines as offsets to the true corners? Under closer inspection of the chain of title for the property, we often find no mention of intention to dedicate fee simple right of way. The property likely passed multiple conveyances using such description which patently severs the subject property from the area of the prescriptive easement. How then is best to handle the severed strip and the property fronting the road?

Provided there is no affirmative fee simple dedication on record, accepted rules of law for reconstruction of intent, namely, that "called for" natural monument overrides an artificial monument, thus center of traveled way overrides the set pipe if the deed calls the road as the boundary. Also provided the metes and bounds description clearly indicates a property not including the road, and is whole and complete upon its face, the deed description can be interpreted primarily in two ways using existing case law as guidance.

More recent roads and streets are likely conveyed to the municipality. Dedication of platted streets conveys in fee simple to the municipality upon plat recordation after July 1, 1946 when the (state) Subdivision Code authorized the action of automatically conveying fee of rights-of-way of duly approved subdivisions to the municipality. (For further information, see Code of Virginia § 15.2-2265. Recordation of approved plat as transfer of streets, termination of easements and rights-of-way, etc.)

¹ "Where the description in a deed is not ambiguous, but certain and complete, there is no occasion to resort to extrinsic evidence to ascertain the intent of the parties as to the land intended to be conveyed," (Ault v. Clark, 112 N.E. 843 (1916)). Assume the strip may not have conveyed. The preferred solution is cleaning the chain of title. This may be the most advantageous solution when working toward a fee simple dedication for expanding the road. Cleaning the title of uncertainties by using eminent domain condemnation on the severed strip, via a plat styled for *Heirs and Assigns of <name of Last Known Owner>, and/or Owners Unknown* is an effective solution allowing any interested parties to come forward yet, still gaining fee simple title for the City, County, Town, or Commonwealth. This solution should be undertaken in consultation with the municipality.

The prescriptive right of way roads in VDOT Secondary Street System Maintenance are often referred to as "Byrd Act Roads." This misnomer generally refers to roads not dedicated in fee simple. Nothing within the act guides the surveyor on how to delineate the existing roads. The Byrd Act is legislation from Virginia Acts of Assembly, VA 1932, which provided relief to counties for road construction and maintenance. It created the Secondary System of Highways, and passed whatever title and interests in public roads, held by participating counties to the Commonwealth. However, in 1932, almost all roads were by common use, prescriptive. Counties generally held no title interests to the roads at that time.

Board Guidance

Surveyors often retrace property boundaries abutting public roads with no recorded fee simple right of way. These roads are often described as **prescriptive right of way** or **prescriptive easement** and are normally 30' wide. The following shall apply to the location of the property line along these roads:

Based on the recorded descriptions the surveyor shall determine when the road is the controlling monument, as in this example: "along the Ox Road, the following courses, N 27 1/2" W, 9 poles."

Generally, calls for the center of the road, along the road, or similar phrases indicate the monument is controlling. In those cases, the center of the road is the boundary.

When there is evidence of an old road scar or the current road having been in a different location, a determination of whether to use the current road or the old road location shall be made based on the preponderance of the evidence and information that can be obtained. The property line shall be established using the center of one road location or the other.

Under no circumstance shall the property line be established as 15' from the center of the road without recorded fee simple dedication for public road purposes.

Surveyors often retrace property boundaries abutting public roads with no recorded fee simple right of way where a previous survey has mistakenly established the property line as being 15' off the center of the road. The following shall apply with regard to the location of the property line along the road in such situations:

Unless there is evidence to the contrary, the assumption shall be made that the intent was not to sever or create a parcel 15' wide along the road. Further, the assumption shall be made that the "grantor is presumed to intend to convey the largest bundle of rights he or she possesses." The new survey shall go to the center of the center of the road or old property line location as described previously.

2 In absence of c " '

In absence of a "clearly and expressly reserved legal title," (Smith v. Smith, 622 A.2d 642 (1993)) assume the grantor conveyed the full bundle of rights they held, not intending to hold back a strip. Inconsistencies and uncertainties are "resolved in favor of the grantee as long as such a construction does not violate any apparent intention of the parties to the transaction." Rohner v. Niemann, 380 A.2d at 552. (Id.) and "a conveyance of title to adjacent property served by an easement is presumed to pass title to the center line of the easement. 12 Am.Jur.2d Boundaries §§ 22, 38, 54 and 55 (1964). (Id.) This approach assumes the title passed with each conveyance and likely is sufficient for successive conveyances not submitting property to an act of subdivision, nor a fee simple dedication for an expansion of the road.

Surveyors should be aware of the statute, administrative code, case law, and agency guidance for solving boundaries involving public roads without recorded fee simple right of way. There are several resources in the references below with which the practicing surveyor should be familiar.

References

Ault v. Clark, 112 N.E. 843 (1916)

Code of Virginia, 2020, Title 15.2. Counties, Cities and Towns, Chapter 22. Planning, Subdivision of Land and Zoning, § 15.2-2265. Recordation of approved plat as transfer of streets, termination of easements and rights-of-way, etc. Retrieved from: https://law.lis.virginia.gov/vacode/title15.2/chapter22/

Code of Virginia, 2020, Title 33.2. Highways and Other Surface Transportation Systems Chapter 1. Definitions and General Provisions, § 33.2-105. Evidence as to existence of a public highway. Retrieved from: https://law.lis.virginia.gov/vacode/title33.2/chapter1/section33.2-105/

Smith v. Smith, 622 A.2d 642 (1993)

Spainhour v. Huffman, 237 Va. 340, 377 S.F.2d. 615; 1989 Va.

Survey Manual, Virginia Department of Transportation, 2019. Retrieved from: http://www.virginiadot.org/business/locdes/survey_manual.asp

Virginia Administrative Code, 2020, Title 18. Professional and Occupational Licensing. Agency 10. Board for Architects, Professional Engineers, Land Surveyors, Certified Interior Designers and Landscape Architects, Chapter 20. 18VAC10-20-370. Minimum Standards and Procedures for Land Boundary Surveying Practice. 2018, Retrieved from: va. 68,70, ¿
Waterials contained cons https://law.lis.virginia.gov/admincode/title18/agency10/chapter20/section370/

Ward v. Harper, 234 Va. 68, 70, 360 S.E.2d 179, 181 (1987)



THE CHADWICK LAW FIRM

8521 Leesburg Pike, Suite 740, Vienna, VA 22182 (703) 677-3480 jay.chadwick@chadwickpllc.com

July 10, 2023

Via Email to APELSCIDLA@dpor.virginia.gov

Kathleen R. Nosbisch, Executive Director DPOR 9960 Mayland Drive, Suite 400 Richmond, Virginia 23233

Re: Response to Request for Public Comment on 18 VAC 10-20

Dear Ms. Nosbisch:

I write in response to DPOR's request for public comment on 18 VAC 10-20, on behalf of my client Lessard Design, Inc. ("LDI"). LDI requests that DPOR consider repealing or modifying 18 VAC 10-20-40 Subsection F.

18 VAC 10-20-740 Subsection F ("Subsection F") provides as follows:

"Except as authorized by 18VAC10-20-760 A 2, a regulant shall not utilize the design, drawings, specifications, or work of another regulant to complete or to replicate any work without the written consent of the person or organization that owns the design, drawings, specifications, or work."

Subsection F requires that a regulant, such as an architect,² obtain the written consent of the owner of another architect's work before using or modifying that work.³ The purpose of

A copy of 18 VAC 10-20-740 is enclosed with this letter.

² Lessard Design Inc. is a full-service, national architecture firm based in Tysons Corner, Virginia (https://www.lessarddesign.com/). Accordingly, this letter focuses on Subsection F's application to architects and their work. While the positions advanced in this letter may apply to engineers and their work, DPOR should separately consider the application of Subsection F to the engineering profession.

³ In this letter, the term "work" means the "design, drawings, specifications, or work" referenced in Subsection F, the term "original architect" means the architect that created the work, the term "subsequent architect" means an architect that has been engaged to utilize or modify the original architect's work, and the term "client" means the client (generally a property owner or contract purchaser) who engaged the original architect to create the work and the subsequent architect to modify the original architect's work.



DPOR July 10, 2023 Page 3

architect obtain the consent of the original architect in this circumstance, even when the client already has a license to modify the work. By doing so, Subsection F gives the original architect a second opportunity to extract compensation for work for which it has already been compensated.

- 3. <u>Subsection F permits an original architect to act arbitrarily</u>. Subsection F does not require that an original architect act reasonably or promptly in providing its consent. In the absence of such a requirement, the original architect may withhold or delay its consent even in cases where changes to its work are minimal, or the original architect is not capable of making the changes. The original architect could presumably condition its consent on the payment of a substantial unearned fee, deterring healthy competition in the market for architectural services.
- 4. <u>Subsection F's remedies are extreme</u>. An architect that violates Subsection F exposes itself to disciplinary action and sanctions under 18 VAC 10-20-790, even where the original architect's work was not sufficiently original to enjoy copyright protection. The threat of sanctions under such circumstances is plainly unreasonable. Even in cases where a prior architect's work enjoys copyright protection, copyright law already provides appropriate remedies for unauthorized use of the work. The Virginia Administrative Code should not convert a civil copyright violation into a licensing issue.

CONCLUSION

DPOR should consider the objectives behind Subsection F and consider appropriate revisions. If DPOR determines that Subsection F is needlessly duplicative of copyright law, then it should repeal it. If DPOR determines that Subsection F furthers valid objectives in the regulation of architects, then DPOR should modify Subsection F to accomplish the following:

- A. Narrow the scope of work for which consent is required to copyrighted works, or to works that enjoy some other legally recognized protection, and only require such consent to the extent that a subsequent architect's use infringes on the original architect's work;
- B. Eliminate any requirement to obtain consent for non-original works, functional works, or elements in a work that are required by zoning codes, building codes, or other published design guidelines;
- C. Require the original architect to act promptly and reasonably in providing or withholding consent, and provide a procedure for the use of an original architect's work when the original architect is unavailable or cannot be located; and
 - D. Allow a licensee or similar holder of rights in a copyrighted work to provide the consent required by Subsection F.

18VAC10-20-740. Professional responsibility.

- A. Unless exempt by statute, all architectural, engineering, land surveying, landscape architectural, and interior design work must be completed by a professional or a person performing the work who is under the direct control and personal supervision of a professional.
- B. A professional shall be able to clearly define his scope and degree of direct control and personal supervision, clearly define how it was exercised, and demonstrate that he was responsible within that capacity for the work that he has sealed, signed, and dated. For the work prepared under his supervision, a professional shall:

 1. Have detailed professional knowledge of the work;

 2. Exercise the degree of direct control over work that includes:

 a. Having control over decisions on technical matters of policy and design;

- b. Personally making professional decisions or the review and approval of proposed decisions prior to implementation, including the consideration of alternatives to be investigated and compared for designed work, whenever professional decisions are made that could affect the health, safety, and welfare of the public involving permanent or temporary work;
- c. The selection or development of design standards and materials to be used; and
- d. Determining the validity and applicability of recommendations prior to incorporation into the work, including the qualifications of those making the recommendations;
- 3. Have exercised his professional judgment in professional matters that are embodied in the work and the drawings, specifications, or other documents involved in the work; and
- 4. Have exercised critical examination and evaluation of an employee's, consultant's, subcontractor's, or project team member's work product, during and after preparation, for purposes of compliance with applicable laws, codes, ordinances, regulations, and usual and customary standards of care pertaining to professional practice.
- C. The regulant shall not knowingly associate in a business venture with or permit the use of his name by any person or firm when there is reason to believe that person or firm is engaging in activity of a fraudulent or dishonest nature or is violating statutes or any of these regulations.
- D. A regulant who has knowledge that any person may have violated or may currently be violating any of these provisions, or the provisions of Chapters 7 (§ 13.1-542.1 et seq.) and 13 (§ 13.1-1100 et seq.) of Title 13.1 or Chapters 1 (§ 54.1-100 et seq.) through 4 (§ 54.1-400 et seq.) of Title 54.1 of the Code of Virginia, shall inform the board in writing and shall cooperate in furnishing any further information or assistance that may be required by the board or any of its agents.
- E. Upon request by the board or any of its agents, the regulant shall produce any plan, plat, document, sketch, book, record, or copy thereof concerning a transaction covered by this chapter and shall cooperate in the investigation of a complaint filed with the board against a regulant.
- F. Except as authorized by 18VAC10-20-760 A 2, a regulant shall not utilize the design, drawings, specifications, or work of another regulant to complete or to replicate any work without the written

➤ Landscape Architects

- Virtual Information Sessions Available for Upcoming Proposed Chesapeake Bay Preservation Ordinance (CBPO) and Public Facilities Manual (PFM)- Emailed on February 14, 2024
- Safe Travels! Briefing Pack & Trip Info- Emailed on February 20, 2024
- FW: Surveyors Week Proclamation- Emailed on February 26, 2024
- CLARB Correspondence
 - i. New Board Executives, Members and Staff encouraged to attend ICOR Orientation – Emailed February 16, 2024
 - ii. Tomorrow! Orientation for new Board Executives, Members and Staff-Emailed on February 20, 2024
 - iii. Join us tomorrow for Part 3 of Design Meets Dialogue Emailed February 20, 2024
 - iv. Leading with Foresight: recording, slides & survey Emailed on February 24, 2024
 - v. Recording now available: Spring Licensure Summit with ASLA + CLARB Emailed on March 17, 2024
 - vi. Public Speaking Tips and Tricks: recording, slides & survey Emailed on March 17, 2024
 - vii. Design Meets Dialogue: Communication resources, call for submissions Emailed on March 17, 2024
 - viii. Tomorrow: In the Know with ARPL Emailed on March 18, 2024
 - ix. Register now for the CLARB Membership Mid-year Update Emailed on March 20, 2034

Professional Engineers

- Virtual Information Sessions Available for Upcoming Proposed Chesapeake Bay Preservation Ordinance (CBPO) and Public Facilities Manual (PFM)- Emailed on February 14, 2024
- Safe Travels! Briefing Pack & Trip Info- Emailed on February 20, 2024
- FW: Surveyors Week Proclamation- Emailed on February 26, 2024
- NCEES Correspondence
 i. ALEC Labor Ref.
 ii. Nomination of Li
 on February 16, 2
 iii. Candidate for Soiv. (MBA Lin^{1...}
 v. NCF^{-...}
 - i. ALEC Labor Reform Policy- Emailed on February 15, 2024
 - ii. Nomination of Linda H. Bergeron for Southern Zone Secretary-Emailed on February 16, 2024
 - iii. Candidate for Southern Zone Secretary-Emailed on February 23, 2024
 - iv. (MBA Link) To Southern Zone MBA's Emailed on February 24, 2024
 - v. NCEES seeks licensed engineers' professional expertise and advice Emailed on February 26, 2024
 - vi. (MBA Link) Proposed Bylaws Revisions Emailed on February 26, 2024
 - vii. Fw: NCEES Southern Zone interim meeting—candidates for zone office Emailed on February 29, 2024
 - viii. Universal Licensing Effects Research Emailed on March 4, 2024
 - ix. EXT:NCEES Southern Zone Secretary Election Linda Bergeron Emailed on March 13, 2024

- x. Reminder: ARPL 2024 Legislative and Activities Update starts in 1 day Emailed on March 18, 2024
- xi. 2024 Southern Zone Interim Meeting materials Emailed on April 2, 2024
- Between NCEES and the U.K. Engineering Council Emailed on April 2, 2024 xii. (MBA Link) Understanding the Mutual Recognition =0AAgreement
- xiii. NCEES seeks licensed engineers' professional expertise and advice Emailed on April Emailed on April 22, 2024

 JK/NCEES Mutual Recognition Agreement Update

 rveyors

 // irtual Information Sessions Available for II
- UK/NCEES Mutual Recognition Agreement Update

➤ Land Surveyors

- Virtual Information Sessions Available for Upcoming Proposed Chesapeake Bay Preservation Ordinance (CBPO) and Public Facilities Manual (PFM)- Emailed on February 14, 2024
- Safe Travels! Briefing Pack & Trip Info- Emailed on February 20, 2024
- FW: Surveyors Week Proclamation- Emailed on February 26, 2024
- NCEES Correspondence
 - i. ALEC Labor Reform Policy, Emailed on February 15, 2024
 - ii. Nomination of Linda H. Bergeron for Southern Zone Secretary-Emailed on February 16, 2024
 - iii. Candidate for Southern Zone Secretary-Emailed on February 23, 2024
 - iv. (MBA Link) To Southern Zone MBA's Emailed on February 24, 2024
 - v. NCEES seeks licensed engineers' professional expertise and advice Emailed on February 26, 2024
 - vi. (MBA Link) Proposed Bylaws Revisions Emailed on February 26, 2024
 - vii. Fw: NCEES Southern Zone interim meeting—candidates for zone office Emailed on February 29, 2024
 - viii. Universal Licensing Effects Research Emailed on March 4, 2024
 - EXT:NCEES Southern Zone Secretary Election Linda Bergeron -Emailed on March 13, 2024
 - Reminder: ARPL 2024 Legislative and Activities Update starts in 1 day Emailed on March 18, 2024
 - xi. 2024 Southern Zone Interim Meeting materials Emailed on April 2, 2024
- Materials contains. xii. (MBA Link) Understanding the Mutual Recognition =0AAgreement Between NCEES and the U.K. Engineering Council – Emailed on April 2, 2024
 - xiii. NCEES seeks licensed engineers' professional expertise and advice Emailed on April - Emailed on April 22, 2024
 - VAS Correspondence/Update
 - i. Submit Your Plat Today- Emailed on February 15, 2024

- ii. Register Today for the VAS Annual Convention- Emailed on February 21, 2024
- iii. VAS Important Hotel Information- Emailed on February 22, 2024
- iv. Plat Deadline Only Week Away Emailed on March 1, 2024
- vi. Why You Should Attend the VAS Convention Emailed on March 17, 2024
 vii. VAS Election Results Emailed on March 13, 2024
 viii. Surveyors Week Activities Emailed on March 17, 2024
 ix. VAS 76th Annual Convention April 3-6, 2024

 CALS Correspondence
 i. DCALS Spring Banquet Dinner- Emailed on February 14, 2024
 ii. DCALS Spring Event 1 Spring D

DCALS Correspondence

- 27, 2024
- iii. DCALS Spring Event 2 Spring Seminar -24- Emailed on February 27, 2024

> Architects

- Virtual Information Sessions Available for Upcoming Proposed Chesapeake Bay Preservation Ordinance (CBPO) and Public Facilities Manual (PFM)- Emailed on February 14, 2024
- Safe Travels! Briefing Pack & Trip Info- Emailed on February 20, 2024
- FW: Surveyors Week Proclamation- Emailed on February 26, 2024
- NCARB Correspondence
 - i. January NCARB Update-Emailed on February 14, 2024
 - ii. The Volunteer Quarterly: President Bake Shares a Mid-Year Update-Emailed on February 15, 2024
 - iii. Deveron Q. Sanders-FY23 At-large Director Candidacy- Emailed on February 15, 2024
 - iv Candidate for FY25 At-Large Director- Emailed on February 15, 2024 v. NCARB January Fast Facts- Emailed on February 15, 2024
 - Candidacy for Public Director- Emailed on February 20, 2024
 - John Patrick Redemacher- Candidacy for Second Vice President on the FY 2025 NCARB Board of Directors- Emailed on February 20, 2024
 - Ed Marley Candidacy for Vice President/President Elect NCARB Board of Directors – Emailed on February 20, 2024
 - ix. Improving the Path for Future Architects- Emailed on February 22, 2024
 - x. Kevin J. Singh- Candidate for FY25 At-Large Director- Emailed on February 22, 2024
 - xi. ARE Update- ARE 5.0 New Guidelines Emailed on February 24, 2024
 - xii. ARE Update: NCARB Issues Sanctions for Exam Candidate Misconduct Emailed on February 27, 2024
 - xiii. VA February Data Report- Emailed on February 5, 2024
 - xiv. February NCARB Update- Emailed on February 14, 2024

Materials contain

- xv. Score Report Release Timing Update Reminder Emailed on March 14, 2024
- xvi. VA March Data Report Emailed on April 2, 2024
- xvii. NCARB March Fast Facts Emailed on April 3, 2024
- xviii. ARE Update: New PSI Security Measure- Emailed on April 19, 2024
 - xix. Re: Reminder: Letter of Credentials for NCARB Voting Delegate -
- AA. AKE Update PSI Security Update- Emailed April 23, 2024

 xxi. Congratulations to Tim Colley who won a contested election for Secretary Region 2

 IA Correspondence

 i. AIA Virginia March Member Newsletter

 ii. AIA Virginia March Member Newsletter
- AIA Correspondence

 - ii. AIA Virginia April Member Newsletter Emailed on April 17, 2024

> Certified Interior Designers

- Virtual Information Sessions Available for Upcoming Proposed Chesapeake Bay Preservation Ordinance (CBPO) and Public Facilities Manual (PFM)- Emailed on February 14, 2024
- Safe Travels! Briefing Pack & Trip Info- Emailed on February 20, 2024
- FW: Surveyors Week Proclamation- Emailed on February 26, 2024
- - i. New & Shiny Things!) Emailed on February 16, 2024
- Things: Emailed of February 16, 202

 It Feels Like Just Yesterday- Emailed on V. CIDO Q2 News Emailed on April 2, 2024 ii. New Board Executives, Members and Staff encouraged to attend ICOR
 - iii. It Feels Like Just Yesterday- Emailed on February 20, 2024
 - iv. Call for Nominations is Open! Emailed on March 11, 2024

Licensed and Certified Population

As of April 1, 2024	riois
APELSCIDLA Businesses	4,142 ; SUESTION
Architects	7,751
Professional Engineers	31,245
Land Surveyors	1,229
Land Surveyors B	56
As of April 1, 2024 APELSCIDLA Businesses Architects Professional Engineers Land Surveyors Land Surveyors B Land Surveyor Photogrammetrists Certified Interior Designers Landscape Architects	93
Certified Interior Designers	467
Landscape Architects	984
Professional Engineers Land Surveyors B Land Surveyor Photogrammetrists Certified Interior Designers Landscape Architects	

Department of Professional and Occupational Regulation Statement of Financial Activity

Board for APELSCIDLA 954160

2022-2024 Biennium March 2024

	_	Biennium-to-Date Comparison					
	March 2024	July 2020 -	July 2022 -				
	Activity	March 2022	March 2024				
Cash/Revenue Balance Brought Forward		10%	184,558				
Revenues	143,540	3,128,132	3,187,313				
Cumulative Revenues		106,10	3,371,871				
Cost Categories:	0	cod kilcho					
Board Expenditures	14,673	288,855	332,340				
Board Administration	93,733	1,144,367	1,284,305				
Administration of Exams	5,613	69,901	50,012				
Enforcement	93,735 5,613 9,456 1,247 86,932	107,722	133,396				
Legal Services	247	11,904	12,117				
Information Systems	86,932	825,550	886,385				
Legal Services Information Systems Facilities and Support Services Agency Administration Other / Transfers Total Expenses	17,701	315,469	309,555				
Agency Administration	59,301	536,519	878,884				
Other / Transfers	0	(2)	(575)				
Total Expenses	288,656	3,300,286	3,886,420				
Transfer To/(From) Cash Reserves	(81,357)	0	(542,263)				
Ending Cash/Revenue Balance			27,714				
March Posoryo Roginning Ralanco							
Cash Reserve Deginning Dalance	987,900	0	1,448,807				
Change in Cash Reserve	(81,357)	0	(542,263)				
Ending Cash Reserve Balance	906,544	0	906,544				
Number of Regulants							
Current Month	45,967						
Previous Biennium-to-Date	44,233						

Department of Professional and Occupational Regulation Supporting Statement of Year-to-Date Activity

Board for APELSCIDLA - 954160 Fiscal Year 2024

	Department of Professional and Occupational Regulation Supporting Statement of Year-to-Date Activity Board for APELSCIDLA - 954160 Fiscal Year 2024																	
						Board for APELSCIDLA - 954160 Fiscal Year 2024							disosi					
	Jul	Aug	Sep	Oct	Nov	Dec	Jan	Feb	Mar	Apr	Мау	Jun	Fiscal YTD Charges	Planned Annual Charges	Current Balance	Projected Charges at 6/30	Projected 'Favorable (Ui	
Board Expenditures	11,269	17,653	19,251	12,618	23,188	25,660	12,589	0	0	C		00/0	122,228	207,179	84,950	203,758	3,421	1.7%
Board Administration	58,767	56,871	84,637	29,759	62,364	91,714	35,373	0	O	>		Still!	419,485	935,341	515,855	654,677	280,664	30.0%
Administration of Exams	3,302	3,873	5,505	1,840	3,701	5,533	1,867			10 ¹	,0,	(25,622	50,675	25,053	40,303	10,372	20.5%
Enforcement	6,225	6,468	9,728	3,531	6,431	9,702	3,232	0	NO O	OIII O	OPO	(45,317	100,735	55,418	71,014	29,721	29.5%
Legal Services	0	0	0	0	0	0	2,494	100	red)		0	(2,494	4,989	2,494	4,276	713	14.3%
Information Systems	25,505	59,708	48,211	33,571	37,465	45,695	8,032			C	0	(258,188	525,607	267,419	430,105	95,502	18.2%
Facilities / Support Svcs	13,921	13,695	16,651	11,844	13,584	19,219	14,977	S	0	C	0	(103,893	284,250	180,357	173,413	110,837	39.0%
Agency Administration	40,018	43,165	68,738	23,016	46,743	65,434	17,487	0	0	C	0	(304,602	575,757	271,155	483,235	92,522	16.1%
Other / Transfers	0	0	0	~ 9		-2	0	0	0	C	0	(-2	0	2	-3	3	
Total Charges	159,008	201,435	252,722	116,179	193,477	262,955	96,052	0	0	C	0	(1,281,827	2,684,532	1,402,704	2,060,779	623,753	23.2%
	159,008	Nate	and a	ie n														

4/24/2024 YR 2 YTD Expenditures Compared to Budget.xls

- Other Business
- Naterials contained in this age not to be construed as reduration of the later to be construed as redurations. aterials contained in this agenda are proposed topics for discussion of official board position at the proposed topics for discussion of official board position at the proposed topics for discussion of official board position of official board position of official board position at the proposed topics for discussion of official board position at the proposed topics for discussion of official board position at the proposed topics for discussion of official board position at the proposed topics for discussion of official board position at the proposed topics for discussion of the proposed topics f